

sirgar.llyw.cymru carmarthenshire.gov.wales

Annwyl Gynghorydd,

PWYLLGOR CYNLLUNIO - DYDD MAWRTH, 9FED EBRILL, 2024

Gweler yn amgaeedig, yr atodiadau a cynlluniau ar gyfer y cyfarfod uchod.

Rhif ar yr Eitem Agenda

3. PENDERFYNU AR GEISIADAU CYNLLUNIO (Tudalennau 3 - 44)

Yn gywir,

Wendy Walters

Prif Weithredwr

Amg.

Wendy Walters Prif Weithredwr, Neuadd y Sir, Caerfyrddin, Sir Gaerfyrddin SA31 1JP Chief Executive, County Hall, Carmarthen, Carmarthenshire SA31 1JP





Mae croeso i chi gysylltu â mi yn y Gymraeg neu'r Saesneg You are welcome to contact me in Welsh or English

Eitem Rhif 3

Cyngor Sir Caerfyrddin Carmarthenshire County Council

ATODIAD ADDENDUM

Adroddiad Pennaeth Lle a Chynaliadwyedd Lle a Seilwaith

Report of the Head of Place and Sustainability Place and Infrastructure

09/04/2024

I'W BENDERFYNU FOR DECISION



Tudalen 3

Application No	PL/05187
Proposal	The erection of new residential dwellings, vehicular access, open space and other associated infrastructure
Location	Land at Cefncaeau, Llanelli

Details

The following has been received from the Agent with a request that it is drawn to Members attention.

Ecology

- A comprehensive suite of ecological reports was submitted with the planning application Preliminary Ecological Appraisal (PEA), Ecological Impact Assessment (EcIA) and Habitat Regulations Assessment (HRA). The EcIA confirms:
 - no direct impacts to the Llanelli Wildfowl and Wetland Centre will occur from the proposed development and no impacts relating to recreation pressures (Page 17).
 - no significant extent of the habitats identified as suitable for breeding birds will be removed or otherwise impacted by the proposed development (Page 21).
 - great crested newts (GCN) are considered absent from the site, and therefore, there are no likely significant effects on great crested newts (Page 22).
 - no direct impacts on water vole habitats (Page 20).
- NRW has no objection to the proposed development (Eleanor Sullivan, 31 July 2023).
- CCC Ecologist confirmed no objection to the proposal (Sylvia Myers, 16 August 2023).

Highways

- A comprehensive Transport Assessment, Transport Note (TN) and an independent Road Safety Audit (RSA) were produced in support of the application. The TN confirms that:
 - all recommendations from the RSA have been included within the revised site access design (Page 5).
 - the proposal will not have a material impact on the operation of the highway network (Page 6).
 - the alternative junction requested by CCC (Local Highway Authority (LHA)) is an appropriate and safe junction (Page 6).
- Design of the proposed access from the A484 was altered to provide a left-in leftout junction as explicitly requested by the CCC LHA, taking into account comments from the Police.
- The LHA confirmed no objection to the proposed development (D W John, 26 January 2024).

 During the 29th February Planning Committee meeting, Cllr Donoghue raised concerns regarding children wanting to cross the A484 to use cycling routes. Figure 1 shows that there are no cycle routes to the south of the A484. Figure 2 also demonstrates that the vast majority of recreational facilities are located to the northeast of the site. As such, all pedestrian and cyclist movement are likely to be accommodated along the Public Right of Way running adjacent to the site's northern boundary, which provides the most direct and convenient route to facilities.

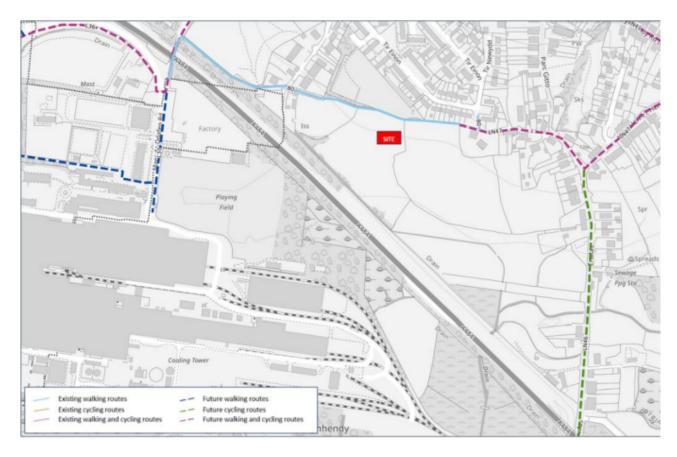


Figure 1: Welsh Government Datamap – Existing and Future Active Travel Routes

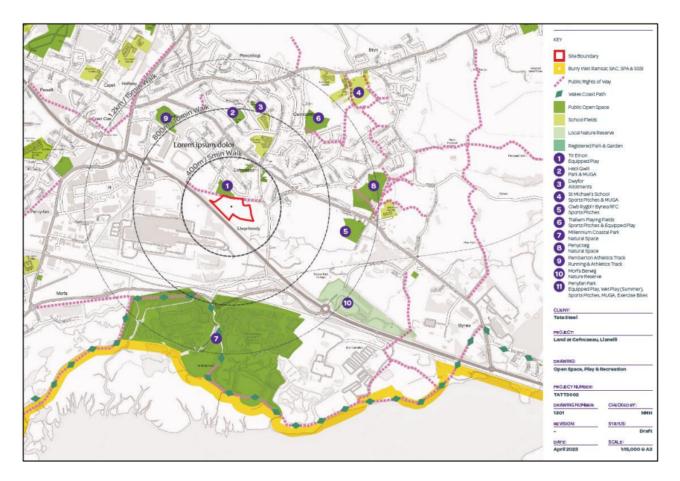


Figure 2: Map of Open Space, Play & Recreation Facilities (Source: Turley Design)

Drainage

- An Outline Surface Water Drainage Strategy was submitted alongside the planning application.
- The Strategy confirms that:
 - the drainage proposal will manage surface water runoff without increasing flood risk to other developments or impacting on water quality downstream (Page 7).
 - no surface water is proposed to enter the public network, resulting in no impact to the existing public network from surface water as a result of the proposals.
- Dŵr Cymru/Welsh Water confirmed it has no objection to the proposal subject to conditions (Clare Powell, 16 January 2023).
- NRW has no objection to the proposed development (Rhian Isaac, 23 February 2024).

Noise/Air Pollution

- A comprehensive Noise Assessment and Air Quality Assessment were produced to accompany the application.
- These confirm:
 - noise levels across the site are predicted to be of a magnitude suitable for the proposed development subject to the implementation of the recommended mitigation measures (Page 27, Noise Assessment).

- with implementation of the recommended measures, no significant impacts are anticipated during the construction phase in terms of air pollution (Page 25, Air Quality Assessment).
- The CCC Environmental Health Officer (EHO) confirmed no objection subject to conditions (Chris Flattery, 16 January 2023).
- Pollution prevention control will be further detailed in a Construction Environmental Management Plan (CEMP), requested as a condition to planning permission (if resolved to be granted).

Mae'r dudalen hon yn wag yn fwriadol

Y Pwyllgor Cynllunio / Planning Committee

09/04/2024

Lle a Chynaliadwyedd - Y Gwasanaethau Cynllunio Place and Sustainability - Planning Services

Lle a Seilwaith | Place and Infrastructure





Y Pwyllgor Cynllunio Planning Committee

Ceisiadau yr argymhellir eu bod yn cael eu cymeradwyo

Applications recommended for approval

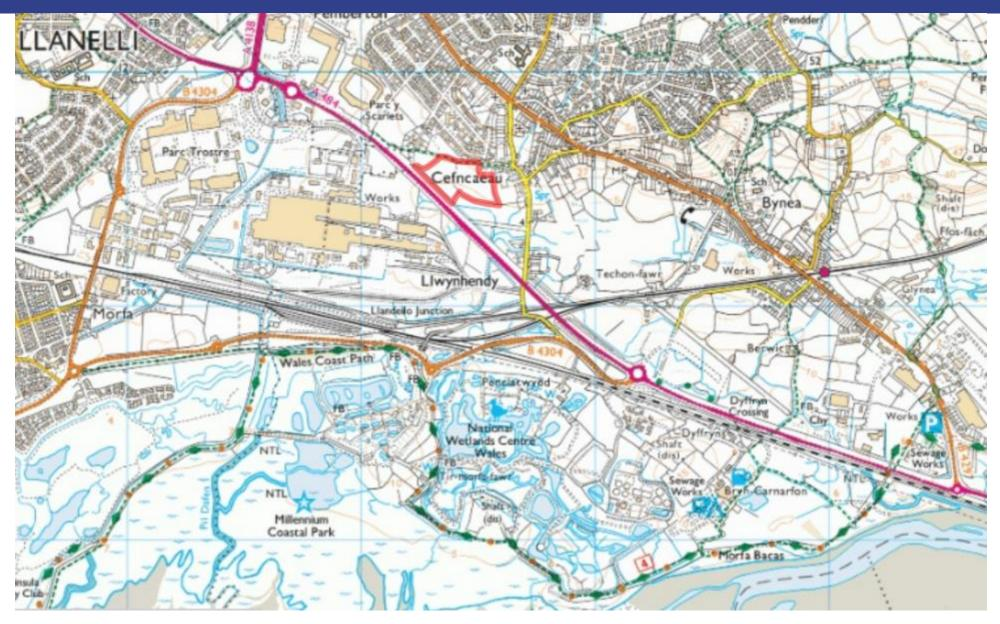



Hugh Towns

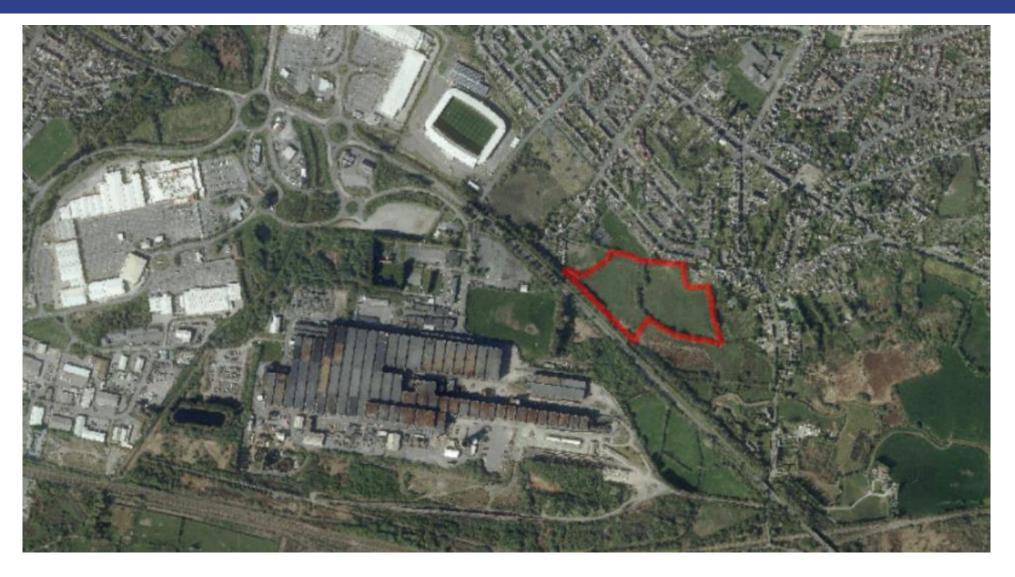
Lle a Chynaliadwyedd - Y Gwasanaethau Cynllunio Place and Sustainability - Planning Services

Lle a Seilwaith | Place and Infrastructure

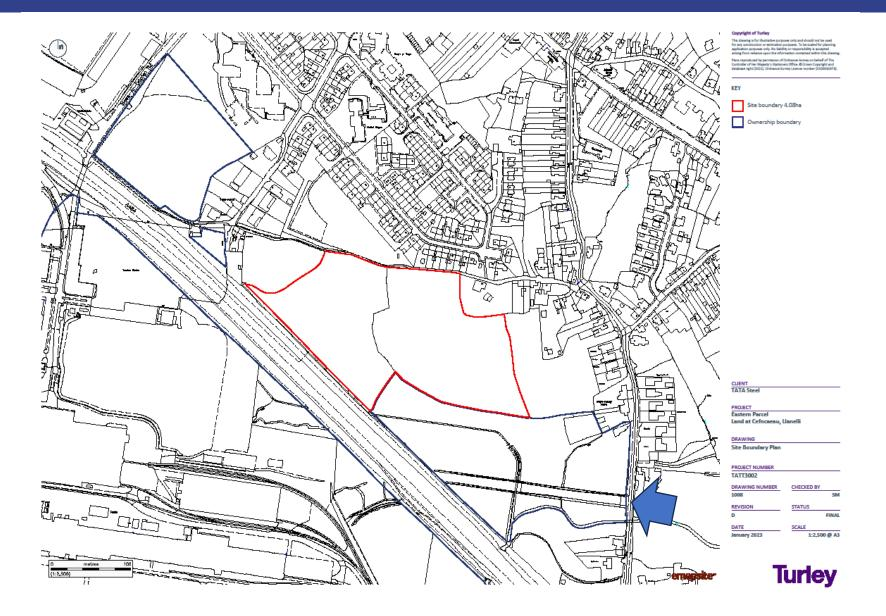
Cyngor **Sir Gâr** Carmarthenshire County Council







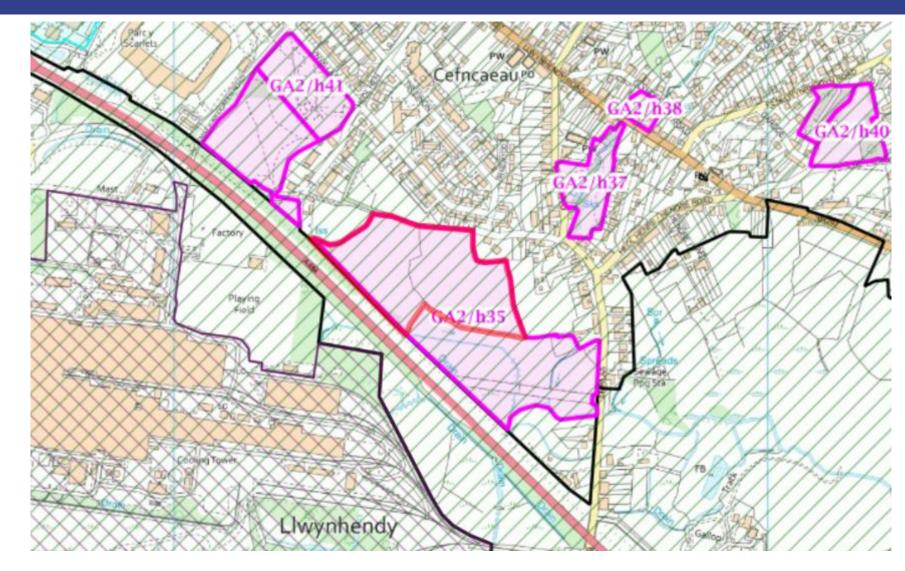
PL/05187 – Location Plan



PL/05187 – PROW & Recreation Open Space



PL/05187 – LDP Allocation



Tudalen 17

PL/05187 – Indicative Masterplan



Copyright of Turley

This drawing left for like history process or known it should not be used for vary cost musicing or within which proposes. The base is address pluring application purpore used is following on approx. Bit is an address pluring which from whereas your the information costs and within this drawing. Here approximate the person like of Cristman address we cobside if The Controller of Harting and your Statistican within the State and database regist your State and a state of Cristmane (2000) for STate (2002) of Cristman and the State of Cristmane (2000) for STate database regist (2002) of chart and any like areas an Intere (2000) for STate (2002).

Application boundary 4.09ha

Ownership boundary

Primary Route

Shared Surface / Private Drive

Private Gardens

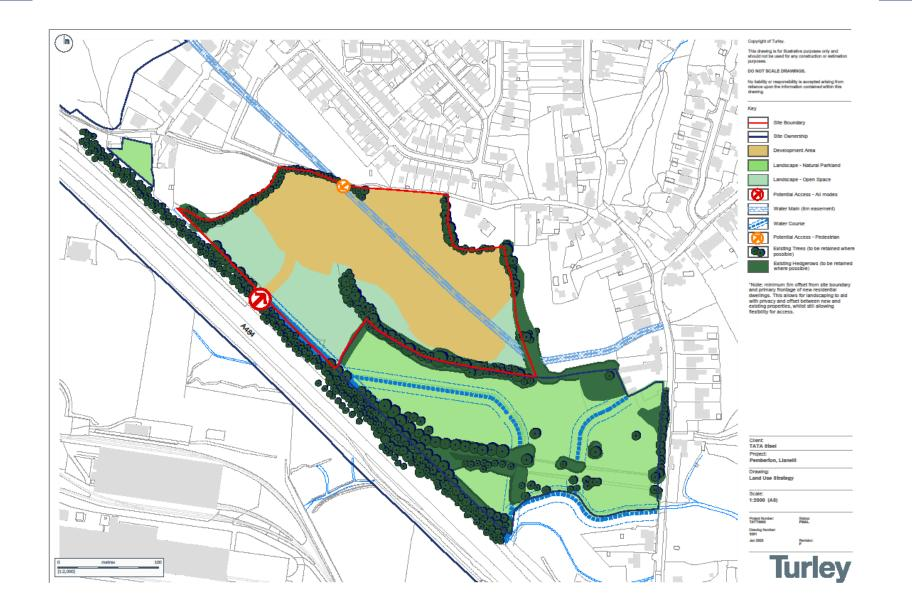
Illustrative Layout

1. Primary Access from A 494
2. Proposed open space, potential for natural play
3. Illustrative Enhanced Landscepe Bund
4. Primary Route
6. Shared Surface Street - loop
6. Opportunity for waking loops into wider area
7. Retained and enhanced water thyres
8. Opportunity for biodiversity enhancements
9. Indicative Attenuation
10. Retained Oak Thee
11. Footpath link to existing Public Right of Way
12. Existing Play Field and Park

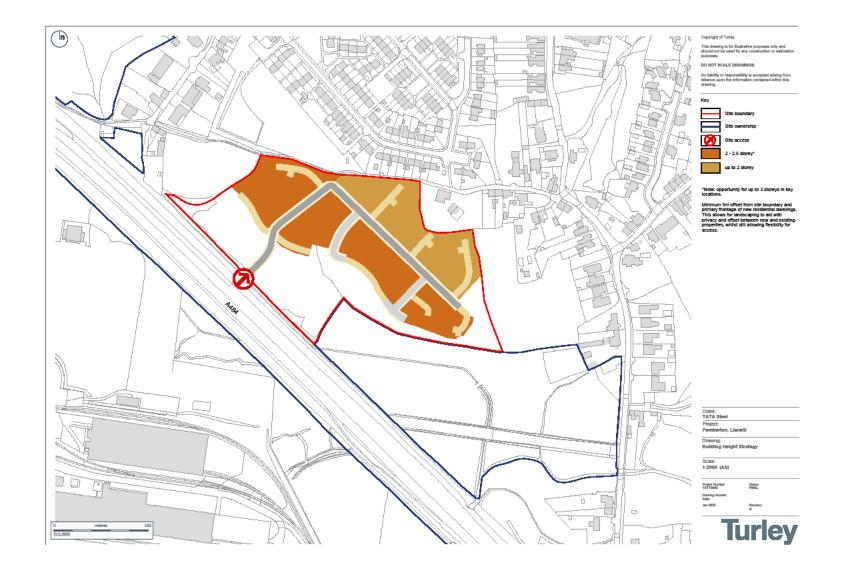
TATA Steel	
PROJECT:	
Land at Cefncae au,	Llanelli
DRAWING:	
	1
Illustrative Masterp	ien
Illustrative Masterp	ien
PROJECT NUMBER:	lan
PROJECT NUMBER:	len
PROJECT NUMBER:	CHECKED BY:
PROJECT NUMBER: TATT3002 DRAWING NUMBER:	CHECKED BY:
PROJECT NUMBER: TATT3002 DRAWING NUMBER:	CHECKED BY:
PROJECT NUMBER: TATT3002 DRAWING NUMBER: 3003	CHECKED BY: SM / WW
PROJECT NUMBER: TATT3002 DRAWING NUMBER: 3003 REVISION	CHECKED BY: SM / WK STATUS:

Turley

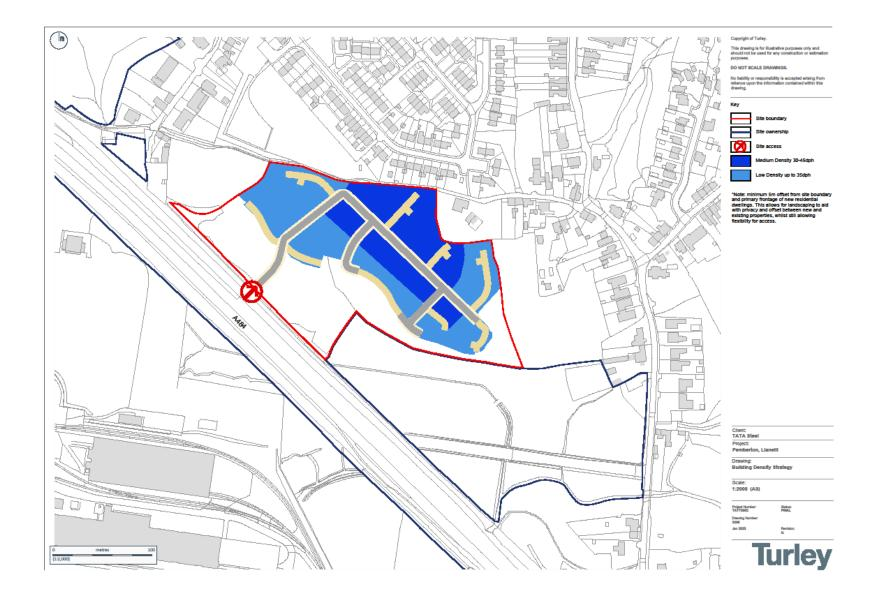
PL/05187 – Land Use Strategy



PL/05187 – Building Height Strategy



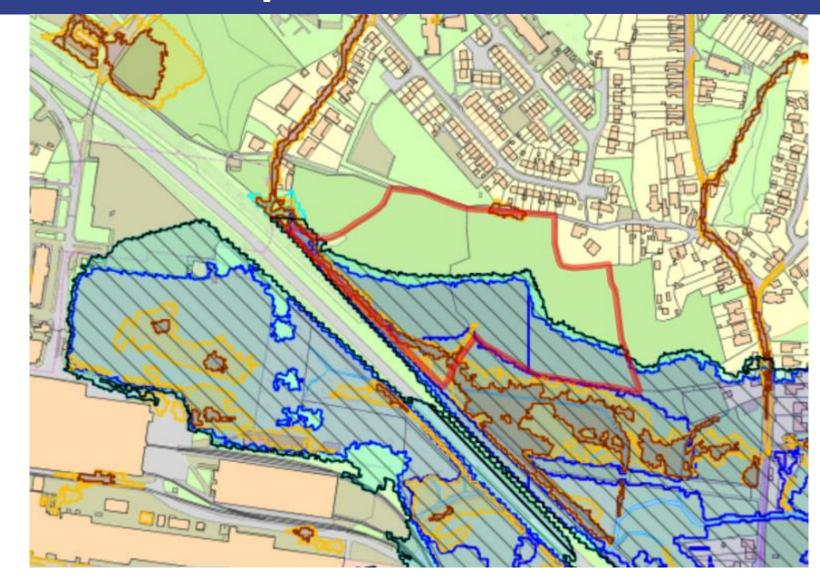
PL/05187 – Building Density Strategy



PL/05187 – Landscape Strategy



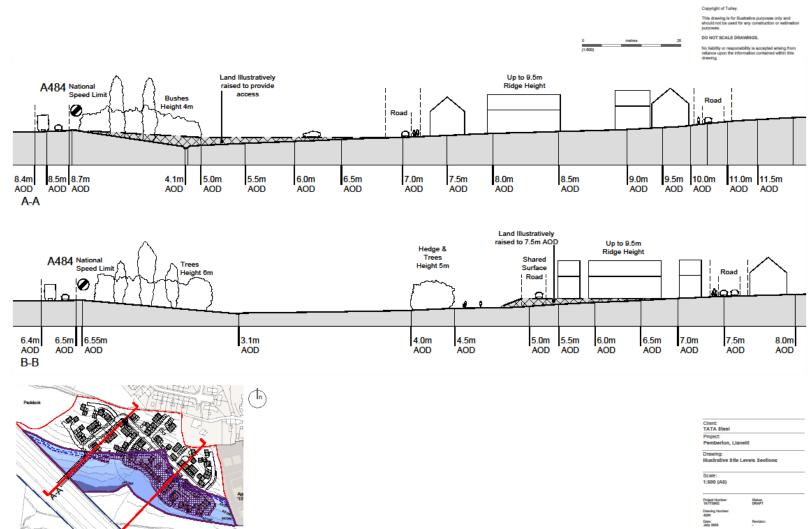
PL/05187 – Flood Map



PL/05187 – Indicative areas of land raising

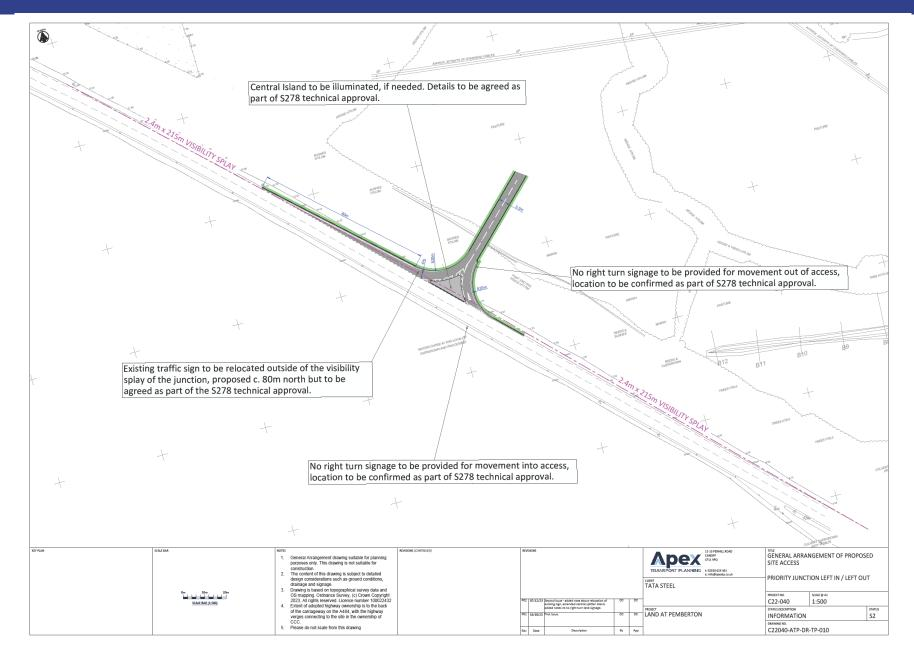


PL/05187 – Illustrative Site Sections




Turley

PL/05187 – A484 Junction




PL/05187 – Location of Access Junction



PL/05187 – Visibility to North West



PL/05187 – Visibility to South East



PL/05187 – Preliminary Ecological Appraisal



Tudalen 30

the second second

PL/05187 – from A484



PL/05187 – Western Field from PROW










Tudalen 35

PL/05187 – Eastern Field from PROW









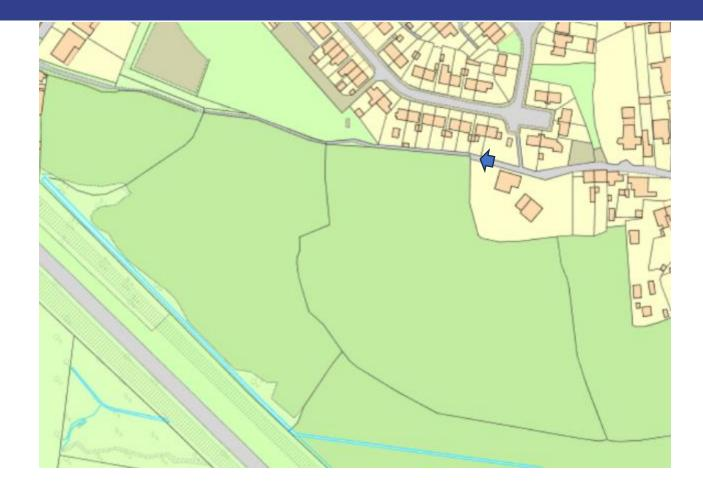


PL/05187 – Tir Einon Park




PL/05187 - PROW





PL/05187 - PROW



Diolch Thank you

sirgar.llyw.cymru

carmarthenshire.gov.wales

Cyngor **Sir Gâr** Carmarthenshire County Council